


## Works when you do

## **GeoMax GNSS family**

Designed to increase your productivity on site



Whatever challenge you face on site, there is a GeoMax GNSS antenna to help you overcome it - mapping, staking out, as-built or utility applications.

No matter the job or the environment, GeoMax antennas provide high measurement accuracy and easy handling. Thanks to the knowledge and experience of our parent company Hexagon, we are able to offer proven state-of-the-art technology. When you purchase a GeoMax GNSS instrument, you can be guaranteed our antenna will perform through time, backed by our worldwide service centres and customer support teams, helping you increase your productivity and profitability.



Scan to find the entire

GeoMax GNSS family
on our website







geomax-positioning.com

©2021 Hexagon AB and/or its subsidiaries and affiliates. All rights reserved.

## **Zenith60 Series**

Newest technology for highest productivity



### The Zenith60 is the true flagship of the GeoMax GNSS receivers.

Its tilt capability lets you measure inaccessible points and speed up your work. You no longer need to spend time levelling the pole. The Zenith60 is calibration-free. Simply rock it back and forth to enable the tilt feature.

The instrument's resistance to electromagnetic fields gives you confidence that you can rely on your data.

With countries no longer supporting 2G and 3G, the 4G LTE module onboard the Zenith60 gives you the certainty of receiving your RTK data now and into the future. The built-in SATEL TR4+ is an exceptional UHF radio, supporting the most established protocols on the market. With the measurement engine from our trusted partner NovAtel and other Hexagon technologies, Zenith60 is an antenna you can trust to do the job right. Of course, the Zenith60 supports all current GNSS systems and signals and is designed to process all future signals.


You have the flexibility to customise the Zenith60 to your needs, as it is available in four different versions. Decide for yourself if you need an antenna with or without tilt capability and / or UHF module.

Scan to find out more on the Zenith60 Series Product Page



## **Zenith40 Series**

Reliably accurate, every time



### With the Zenith40 you are right on point, no matter where you are.

Take advantage of NovAtel's latest fully-featured OEM719 measurement engine. Receive multi-frequency signals from all existing satellite systems worldwide. Struggles with canopy - like working under trees, or inaccurate results because of multipath signals - are significantly improved due to the enhanced GeoMax Q-Lock Pro RTK which also reduces the time-to-fix.

The GeoMax Q-Lock Pro algorithm automatically detects available correction services and selects the one providing the highest accuracy.



#### **Vedad Alic**

Surveyor in construction



Whether it is surveying, staking out or checking surfaces - the Zenith40 is doing a great job. I am using it with X-PAD Ultimate, the best field software for me.

Scan to find out more on the Zenith40 Series Product Page



## **Zenith16 Series**

Gets the job done at an affordable price



## Providing reliable technology and an affordable price, the Zenith16 is our solution to an optimal price-performance ratio.

In combination with GeoMax field controllers and X-PAD software, this receiver unlocks its full potential.

Experience increased productivity and reduced failure rates thanks to the power of Hexagon's cutting-edge technology and the partnership with high-quality brands like SATEL and NovAtel.

GeoMax aims to empower customers with a choice of which features they really need to get the job done. This is why the Zenith16 receiver is available in two different versions, with and without a SATEL radio onboard.



#### Alex Corazza & Fábio Júnior Secchi

**Environmental Engineers** 



Because the Zenith16 is so easy to use, fast and accurate in hard-to-reach places, we can deliver good work that our customers are very happy with. Our region has a very accentuated relief, and the Zenith16 communication masters this situation excellently.

# **Comparison Chart**

		Zenith16	Zenith40	Zenith60
RECEIVER SPECIFICATIONS				
Signal tracking		Dual-frequency	Multi-frequency	Multi-frequency
GPS / GLONASS / Galileo / BeiDou / QZSS / NAVIC/ SBAS		✓/✓/✓/✓/×/✓	<b>√</b>   <b>√</b>	<b>✓/ // // // // // //</b>
L-band: Terrastar-C Pro correction service (PPP)		Х	✓ (opt.)	✓ (opt.)
Tilt compensation		Х	Х	✓
Reliability		99.99%	99.99%	99.99%
Maximum positioning update rate		5 Hz	5Hz, 20 Hz (opt)	5Hz, 20 Hz (opt)
Initialisation time		typ. 4s	typ. 4s	typ 4s
QR-iConnect		✓	✓	✓
X-Pole support		✓	✓	✓
RTK reference station functionality		✓	✓	✓
ACCURACY (RMS)**				
Single baseline RTK	Horizontal: Vertical:	10 mm + 1 ppm 20 mm + 1 ppm	8 mm ± 1 ppm 15 mm ± 1 ppm	8 mm ± 1 ppm (rms) 15 mm ± 1 ppm (rms)
Network RTK	Horizontal: Vertical:	10 mm + 0.5 ppm 20 mm + 0.5 ppm	$8 \text{ mm } \pm 0.5 \text{ ppm}$ 15 mm $\pm 0.5 \text{ ppm}$	8 mm ± 0.5 ppm (rms) 15 mm ± 0.5 ppm (rms)
Static (phase) with long observations	Horizontal: Vertical:	3 mm + 0.1 ppm 3.5 mm + 0.4 ppm	$3 \text{ mm} \pm 0.1 \text{ ppm}$ $3.5 \text{ mm} \pm 0.4 \text{ ppm}$	3 mm + 0.1 ppm (rms) 3.5 mm + 0.4 ppm (rms)
Static and rapid static (phase)	Horizontal: Vertical:	5 mm + 0.5 ppm 10 mm + 0.5 ppm	3 mm ± 0.5 ppm 5 mm ± 0.5 ppm	3 mm ± 0.5 ppm (rms) 5 mm ± 0.5 ppm (rms)
COMMUNICATION				
Power, Bluetooth®, USB, RS232, WLAN		√/√/√/ <b>×</b>	√/√/√/ <b>×</b>	1111111
Cellular modem		Controller internal	3.75G	4G
UHF radio		SATEL (opt.)	SATEL (opt.)	SATEL (opt.)
Raw data / RINEX data logging / NMEA out		1111	11111	1/1/
Data recording		Removable microSD card	Removable microSD card	Removable microSD card and 8 GB internal memory
PHYSICAL SPECIFICATIONS				
Weight (without battery)		1.09 - 1.13 kg	1.14 - 1.18 kg	1.14 kg
Dimensions		Height 95 mm, ø 198 mm	Height 95 mm, ø 198 mm	Height 75mm, ø 166.8 mm
Operating temperature		-40°C to 65°C	-40°C to 65°C	-40°C to 65°C
IP68 proof against water, sand and dust		✓	✓	✓
Shock		Withstands 2 m drop onto hard surface	Withstands 2 m drop onto hard surface	Withstands 2 m drop onto hard surface
POWER SUPPLY				
External power / Internal battery		Lemo® plug / Removable, Li-Ion 2.6 Ah	Lemo® plug / Removable, Li-Ion 2.6 Ah	Lemo® plug / Hot- swappable, Li-Ion 3.4 Ah
Operating time (static/rover)		9 h / 6 h	9h / 6h	12h / 11h
WARRANTY				
Standard Warranty		1 year	1 year	1 year
Extendable warranty		Yes	Yes	Yes


<sup>\*</sup> Support of NavIC is incorporated and will be provided through future firmware upgrade.

Figures quoted assume normal to favourable conditions. GeoMax reserves the right to change, without notice, product offerings or specifications.

<sup>\*\*</sup> Measurement accuracy and reliability are dependent on various factors including satellite geometry, obstructions, observation time, ionospheric conditions, multipath, etc.

## X-PAD Suite

The heart of every GeoMax solution



## Alongside our hardware, GeoMax offers with X-PAD a complete software suite that makes all the difference in your workflow, helping you save time and money.

With its full portfolio of field software, office software and an intuitive cloud platform, X-PAD is the thread that seamlessly connects every step of the workflow. The software suite has been developed based on our customer feedback and perfectly matches the GNSS workflows. It is so easy to use that no extra training is needed, although it is always available upon request.



#### X-PAD Fusion – All-in-one office software

X-PAD Fusion is a desktop software directly integrating geospatial data from TPS, GNSS, scanners and other sensors in a single environment. Different from other software solutions in the market, X-PAD Fusion simply and intuitively manages measurements, coordinates, drawings, point clouds and other types of data in one platform without additional software needed.

## Works when you do

Scan to learn more about **X-PAD Suite** 









#### X-PAD field software – Intuitive, flexible, modern

Our fully-featured X-PAD field software, X-PAD Ultimate, is the world's first Android field data collection software. It's available in two tailored versions: one for surveyors and one for construction professionals. The software is pleasantly simple to use, designed with the latest technology, and is always maintained without any extra costs. With the unique X-PAD Ultimate feature, X-TILT, and the Zenius800, inaccessible points are no longer a challenge. X-TILT automatically calculates a point position by tilting the tablet attached to the prism pole, in two directions. By keeping your X-PERT service active, you can continuously profit from the latest software improvements.



#### X-PAD 365 – One platform, endless services

X-PAD 365, the web-based GeoMax cloud platform, was created to address data management and collaboration challenges surveyors and construction professionals meet every day. It lets you access, store, and share data anytime, anywhere. Your information is always safe, thanks to automatic backups. Furthermore, the Collaborative Survey and Stakeout feature allows several users to work on the same surveying or stakeout project together, sharing real-time surveyed points and drawings and immediately seeing their progress.

## GeoMax additional offerings

Providing more to your success









#### GeoMax field controllers

GeoMax field controllers complete the GNSS solution offering and empower the instruments to reach their full potential.

#### **Hexagon – Guaranteed reliability**

Hexagon is known for driving innovation and technological progress. As part of this group, GeoMax can guarantee its solutions work when you do.

#### Worldwide GeoMax technical & training services

The GeoMax global support team is located around the world – support is available 24 hours a day. With the Total Care Shield Warranty, GeoMax helps you keep your costs under control and reduce the downtime of your GeoMax instruments to a minimum.

GeoMax service centres are at your disposal worldwide.

https://geomax-positioning.com/contact-us/find-a-distributor

GeoMax Academy offers regular technical online webinars. Watch them on demand: https://geomax-positioning.com/services-and-support/webinars







